

P/N: 89202-0101

Copyright

© 2019, FLIR Systems, Inc.

All rights reserved worldwide. Names and marks appearing herein are either registered trademarks or trademarks of FLIR Systems and/or its subsidiaries. All other trademarks, trade names or company names referenced herein are used for identification only and are the property of their respective owners.

Document identity

Publ. No.: 89202-0101 Commit: 59387 Language:

Modified: 2019-09-05 Formatted: 2019-09-06

Website

http://www.flir.com

Customer support

http://support.flir.com

Disclaimer

Specifications subject to change without further notice. Camera models and accessories subject to regional market considerations. License procedures may apply. Products described herein may be subject to US Export Regulations. Please refer to exportquestions@flir.com with any questions.



Imaging and optical data	
Infrared resolution	640 × 480 pixels
UltraMax (super-resolution)1	In FLIR Tools
NETD	<40 mK @ +30°C (+86°F)
Field of view	24° × 18°
Minimum focus distance	 0.15 m (0.49 ft.) Macro mode 50 μm as option
Minimum focus distance with MSX	0.5 m (1.64 ft.)
Focal length	17 mm (0.67 in.)
Spatial resolution (IFOV)	0.7 mrad/pixel
Available extra lenses	 42° (AutoCal) 14° (AutoCal) 6° (service calibration required)
Lens identification	Automatic
f number	1.3
Image frequency	30 Hz
Focus	Continuous LDM One-shot LDM One-shot contrast Manual
Field of view match	Yes
Digital zoom	1–8× continuous
Detector data	
Focal plane array/spectral range	Uncooled microbolometer/7.5–14 μm
Detector pitch	12 µm

 $^{1. \ \} Not \ supported \ when \ using \ macro.$

1 (11) www.flir.com



P/N: 89202-0101

Image presentation	T
Resolution (display)	640 × 480 pixels (VGA)
Surface brightness (cd/m²)	400
Screen size	4 in.
Viewing angle	80°
Color depth (bits)	24
Aspect ratio	4:3
Auto-rotation	Yes
Touchscreen	Optically bonded PCAP
Display technology	IPS
Cover glass material	Dragontrail®
Programmable buttons	2
Viewfinder	Yes
Image adjustment	Automatic Automatic maximum Automatic minimum Manual

Image presentation modes	
Infrared image	Yes
Visual image	Yes
MSX	Yes
Picture in picture	Resizable and movable
Gallery	Yes

Measurement		
Camera temperature range	Object temperature range	Accuracy — for ambient temperature +15 to +35°C (+59 to +95°F)
-20 to +120°C (-4 to +248°F)	-20 to +100°C (-4 to +212°F)	±2°C (±3.6°F)
	+100 to +120°C (+212 to +248° F)	±2%
0 to +650°C (+32 to +1202°F)	0 to +100°C (+32 to +212°F)	±2°C (±3.6°F)
	+100 to + 650°C (+212 to +1202°F)	±2%
+300 to +2000°C (+572 to +3632°F)	+300 to +2000°C (+572 to +3632°F)	±2%

Measurement analysis	
Spotmeter	3 in live mode
Area	3 in live mode
Automatic hot/cold detection	Automatic maximum/minimum markers within area



P/N: 89202-0101

Measurement analysis	
Measurement presets	No measurements Center spot Hot spot Cold spot User preset 1 User preset 2
Difference temperature	Yes
Reference temperature	Yes
Emissivity correction	Yes, variable from 0.01 to 1.0 or selected from materials list
Measurement corrections	Yes
External optics/windows correction	Yes
Screening	0.5°C (0.9°F) accuracy at 37°C (98.6°F) with reference
Alarm	
Color alarm (isotherm)	Above Below Interval Condensation (moisture/humidity/dewpoint) Insulation
Measurement function alarm	Audible/visual alarms (above/below) on any selected measurement function
Set-up	
Color palettes	IronGrayRainbowArcticLavaRainbow HC
Setup commands	Local adaptation of units, language, date, and time formats
Languages	21
Service functions	
Camera software update	Use PC software FLIR Tools
Storage of images	
Storage media	Removable memory: SD card
Time lapse (Periodic image storage)	10 seconds to 24 hours (infrared)
Remote control operation	Using FLIR Tools (using USB cable) FLIR Tools Mobile (over Wi-Fi)
Image file format	Standard JPEG, measurement data included. Infrared-only mode.
Image annotations	
Voice	60 seconds with built-in microphone and speaker (and via Bluetooth) on still images and video
Text	Text from predefined list or soft keyboard on touchscreen



P/N: 89202-0101

Image annotations	
Visual image annotation	Yes
Image sketch	Yes: on infrared only
Sketch	From touchscreen
METERLINK	Wireless connection (Bluetooth) to:
	FLIR meters with METERLINK
Laser distance meter information	Yes
Area measurement information	Yes
GPS	Location data automatically added to every still image and first frame in video from built-in GPS
Video recording in camera	
Radiometric infrared-video recording	RTRR (.csq)
Non-radiometric infrared-video recording	H.264 to memory card
Visual video recording	H.264 to memory card
Video streaming	
Radiometric infrared-video streaming (compressed)	Over UVC
Non-radiometric video streaming (compressed: IR, MSX, visual, Picture in Picture)	 H.264 (AVC) over RTSP (Wi-Fi) MPEG4 over RTSP (Wi-Fi) MJPEG over UVC and RTSP (Wi-Fi)
Visual video streaming	Yes
Visual video streaming Digital camera	Yes
	Yes 5 MP with LED light
Digital camera	177
Digital camera Resolution	5 MP with LED light
Digital camera Resolution Focus	5 MP with LED light Fixed
Digital camera Resolution Focus Field of view	5 MP with LED light Fixed 53° × 41°
Digital camera Resolution Focus Field of view Video lamp	5 MP with LED light Fixed 53° × 41°
Digital camera Resolution Focus Field of view Video lamp Laser pointer	5 MP with LED light Fixed 53° × 41° Built-in LED light Position is automatically displayed on the infrared
Digital camera Resolution Focus Field of view Video lamp Laser pointer Laser alignment	5 MP with LED light Fixed 53° × 41° Built-in LED light Position is automatically displayed on the infrared image
Digital camera Resolution Focus Field of view Video lamp Laser pointer Laser alignment Laser distance meter	5 MP with LED light Fixed 53° × 41° Built-in LED light Position is automatically displayed on the infrared image Activated by dedicated button Class 2, 0.05–40 m (0.16–131 ft.) ±1% of
Digital camera Resolution Focus Field of view Video lamp Laser pointer Laser alignment Laser distance meter Laser	5 MP with LED light Fixed 53° × 41° Built-in LED light Position is automatically displayed on the infrared image Activated by dedicated button Class 2, 0.05–40 m (0.16–131 ft.) ±1% of
Digital camera Resolution Focus Field of view Video lamp Laser pointer Laser alignment Laser distance meter Laser Data communication interfaces	5 MP with LED light Fixed 53° × 41° Built-in LED light Position is automatically displayed on the infrared image Activated by dedicated button Class 2, 0.05–40 m (0.16–131 ft.) ±1% of measured distance
Digital camera Resolution Focus Field of view Video lamp Laser pointer Laser alignment Laser distance meter Laser Data communication interfaces Interfaces	5 MP with LED light Fixed 53° × 41° Built-in LED light Position is automatically displayed on the infrared image Activated by dedicated button Class 2, 0.05–40 m (0.16–131 ft.) ±1% of measured distance USB 2.0, Bluetooth, Wi-Fi, DisplayPort Communication with headset and external
Digital camera Resolution Focus Field of view Video lamp Laser pointer Laser alignment Laser distance meter Laser Data communication interfaces Interfaces METERLiNK/Bluetooth	5 MP with LED light Fixed 53° × 41° Built-in LED light Position is automatically displayed on the infrared image Activated by dedicated button Class 2, 0.05–40 m (0.16–131 ft.) ±1% of measured distance USB 2.0, Bluetooth, Wi-Fi, DisplayPort Communication with headset and external sensors
Digital camera Resolution Focus Field of view Video lamp Laser pointer Laser alignment Laser distance meter Laser Data communication interfaces Interfaces METERLiNK/Bluetooth Wi-Fi	5 MP with LED light Fixed 53° × 41° Built-in LED light Position is automatically displayed on the infrared image Activated by dedicated button Class 2, 0.05–40 m (0.16–131 ft.) ±1% of measured distance USB 2.0, Bluetooth, Wi-Fi, DisplayPort Communication with headset and external sensors Peer to peer (ad hoc) or infrastructure (network) Microphone and speaker for voice annotation of



P/N: 89202-0101

Data communication interfaces	
Video out	DisplayPort
Video connector type	DisplayPort over USB Type-C
Radio	
Operating frequency	Bluetooth + EDR/LE: 2402–2480 MHz
	WLAN 2.4 GHz: 2412-2462 MHz
	WLAN 5 GHz: 5150–5350 MHz (DFS: only slave mode)
	Note that frequency band 5150–5350 MHz is for indoor use only, see national regulations.
RF output (EIRP)	Bluetooth + EDR/LE: < 10 dBm
	WLAN: < 17 dBm
Antenna	Integrated PIFA antenna (gain: maximum 1.4 dBi)
Power system	
Battery type	Rechargeable Li-ion battery
Battery voltage	3.6 V
Battery operating time	> 4 hours at 25°C (77°F) with typical use
Charging system	In camera (AC adapter or 12 V from a vehicle) or two-bay charger
Charging time (using two-bay charger)	3.5 h to 90% capacity, on-screen indicator
Charging temperature	0°C to +45°C (+32°F to +113°F), except for the Korean market: +10°C to +45°C (+50°F to +113°F)
External power operation	AC adapter 90–260 V AC (50/60 Hz) or 12 V from a vehicle (cable with standard plug, optional)
Power management	Automatic shut-down and sleep mode
Environmental data	
Operating temperature range	-15 to +50°C (5-122°F)
Storage temperature range	-40 to +70°C (-40 to 158°F)
Humidity (operating and storage)	IEC 60068-2-30/24 hours, 95% relative humidity, 25–40°C (77–104°F)/2 cycles
EMC	 ETSI EN 301 489-1 (radio) ETSI EN 301 489-17 EN 61000-6-2 (immunity) EN 61000-6-3 (emission) FCC 47 CFR Part 15 Class B (emission)
Radio spectrum	ETSI EN 300 228 FCC Part 15.249 RSS-247 Issue 2
Encapsulation	IP 54 (IEC 60529)
Shock	25g (IEC 60068-2-27)
Vibration	2g (IEC 60068-2-6)
Safety	EN/UL/CSA/PSE 60950-1

\$FLIR

FLIR T860 24°

P/N: 89202-0101

© 2019, FLIR Systems, Inc. #89202-0101; r. 59387;

Physical data	
Weight (including battery)	1.4 kg (3.1 lb.)
Size (L × W × H)	 Lens vertical: 150.5 × 201.3 × 84.1 mm (5.9 × 7.9 × 3.3 in.) Lens horisontal: 150.5 × 201.3 × 167.3 mm (5.9 × 7.9 × 6.6 in.)
Battery weight	195 g (6.89 oz.)
Battery size (L × W × H)	59 × 66 × 94 mm (2.3 × 2.6 × 3.7 in.)
Tripod mounting	UNC 1/4"-20
Housing material	PCABS with TPE, magnesium
Color	Black
Warranty and service	
Warranty	http://www.flir.com/warranty/
Shipping information	
Packaging, type	Cardboard box
Packaging, contents	Accessory box I: Power supply for battery charger Power supply, 15 W/3 A Printed documentation SD card (8 GB) USB 2.0 A to USB Type-C cable USB Type-C to HDMI and PD adapter USB Type-C to USB Type-C cable (USB 2.0 standard) Accessory box II: Lens cap strap Lens cleaning cloth Neck strap Small eyecup Battery (2 ea) Battery charger FLIR Tools+ license card Hard transport case Infrared camera with lens Lens cap, front Lens cap, front and rear (only for extra lenses)
Packaging, weight	5.9 kg (13.0 lb.)
Packaging, size	500 × 190 × 370 mm (19.7 × 7.5 × 14.6 in.)
EAN-13	7332558024959
UPC-12	845188020705
Country of origin	Sweden

Supplies & accessories:

- T199300ACC; Battery
- T199610; Battery charger
- T199347ACC; Hard transport case
- T300030; Option, No radio
- T130531ACC; Large eyecup
- T300188; Hand strap and neck strap

\$FLIR

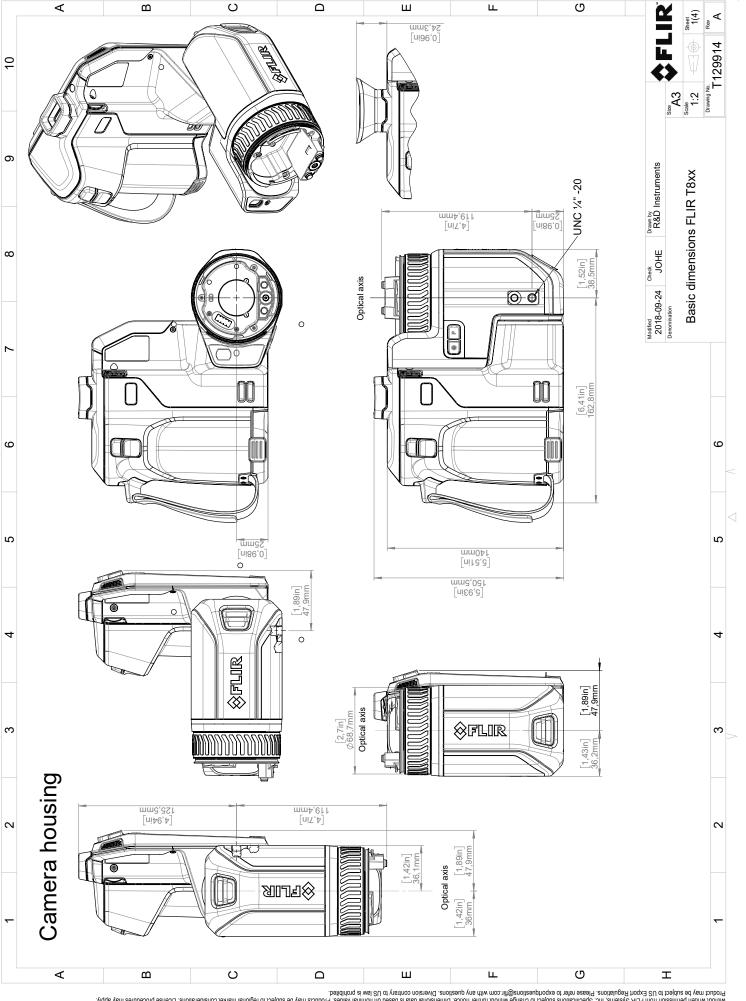
FLIR T860 24°

P/N: 89202-0101

© 2019, FLIR Systems, Inc. #89202-0101; r. 59387;

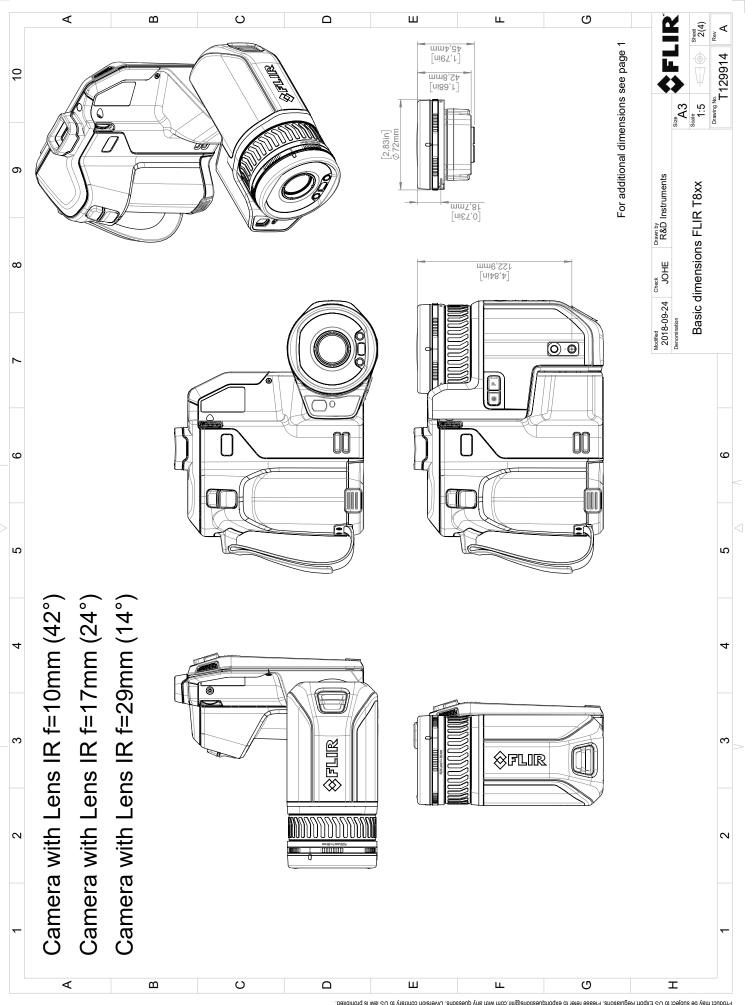
- T199609; Option, Macro mode 71/103 µm for 24°
- T850105; FLIR Inspection Route Camera Option
- T130337ACC; Calibration target
- T199588; Lens 14° + case
- T199589; Lens 24° + case
- T199590; Lens 42° + case
- T300095; Lens 6° with case
- T911630ACC; Power supply for camera, 15 W/3 A
- T911631ACC; USB 2.0 A to USB Type-C cable, 0.9 m
- T911633ACC; Power supply for battery charger
- T911705ACC; USB Type-C to USB Type-C cable (USB 2.0 standard), 1.0 m
- T911706ACC; Car adapter 12 V
- T911845ACC; USB Type-C to HDMI and PD adapter
- T911846ACC; USB 2.0 A to USB Type-C with Power supply
- T198495; Pouch
- T197771ACC; Bluetooth Headset
- T300244; FLIR Route Creator Plugin for FLIR Thermal Studio Pro, 1 Year Subscription
- T300243; FLIR Thermal Studio Pro, 1 Year Subscription
- T300083; FLIR Thermal Studio Pro, Perpetual license
- T198583; FLIR Tools+ (download card incl. license key)
- T198696; FLIR ResearchIR Max 4 (hardware sec. dev.)
- T199013; FLIR ResearchIR Max 4 (printed license key)
- T199043; FLIR ResearchIR Max 4 Upgrade (printed license key)
- INST-EW-0155; Extended Warranty 1 Year for A3xxf, T540, T600/bx, T610, T840, T860
- INST-EWGM-0165; Premium Service Package for T540, T600/bx, T610, T840, T860
- INST-GM-0150; General Maintenance Package for T540, T6xx, T840, T860

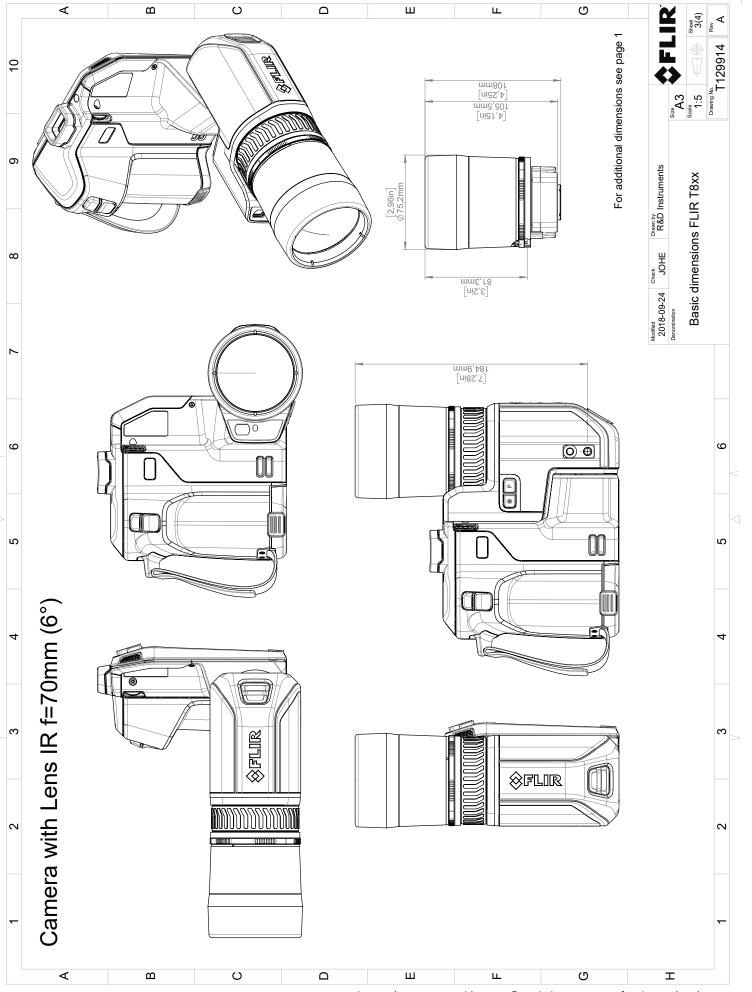
7 (11) www.flir.com



© 2016, FLIR Systems, Inc. All rights reserved worldwide. No part of this drawing may be reproduced, stored in a retrieval system, or transmitted in any for my or by any means, electronic, mechanical, problemspring, recording, or otherwise, without written permission from FLIR Systems, Inc. Specifications unbject to regions unithor notice. Dimensional data is based on nominal values. Products may be subject to regional market considerations. License procedures may apply.

Product may be subject to US Export Regulations. Please refer to exportquestions@inf.com with any questions. Diversion contrary to US law is prohibited.





© 2016, FLIR Systems, Inc. All rights reserved worldwide. No part of this drawing may be reproduced, stored in a retrieval system, or transmitten in only any more any peer stored in a retrieval system, or transmitten permission from FLIR Systems, Inc. Specifications unlike to besoffications unlike in ordine. Diversion routine based on nominal values. Products may be subject to regional market considerations. License procedures may apply.

Product may be subject to US Export Regulations. Please refer to exportingentialing more within any questions. Diversion contrary to US law is prohibited.



February 2, 2019

Täby, Sweden

AQ320246

CE Declaration of Conformity - EU Declaration of Conformity

Product: FLIR T5XX-, T8XX- and GF7X-series Name and address of the manufacturer: FLIR Systems AB PO Box 7376 SE-187 15 Täby, Sweden

This declaration of conformity is issued under the sole responsibility of the manufacturer. The object of the declaration: FLIR T5XX-, T8XX- and GF7X-series (Product Model Name FLIR-T8210). The object of the declaration described above is in conformity with the relevant Union harmonisation legislation:

Directives:

Directive	2012/19/EU	Waste electrical and electric equipment
Directive	2014/53/EU	Radio Equipment Directive (RED)
Directive	1999/519/EC	Limitation of exposure to electromagnetic fields (SAR)
Directive	2011/65/EU	RoHS and 2015/830/EU

Standards:

EMC Radio:	ETSI EN 301 489-1 + -17	EMC for radio, broadband data transmission
Emission:	EN 61000-6-3/A1:2011	EMC – Generic standards
Immunity:	EN 61000-6-2:2005	Electromagnetic Compability Generic
	EN 301489-1:2016 v2.1.0	ERM – EMC for radio equipment
	EN 301489-17:2012 v2.2.1	ERM – EMC Wideband data
Lacor	EN 6002E 1	Cafateraflasson

Laser:

SAR:

Safety:

RoHS:

EN 60825-1

Safety of laser products

Radio:

ETSI EN 300 328 v2.1.1

Harmonized EN covering essential requirements of the R&TTE Directive

ETSI EN 301 893 v.2.1.1

5GHz WLAN

EN 303 413 v1.1.0

Radio Spectrum Efficiency (gps)

EN 50566:2013/AC:2014

EN 62209-02:2010

EN 50581:2012

Handheld and body mounted wireless Handheld and body mounted wireless

IEC 60950-1:2005+A1:2009+

A2:2013 EN 60950-1:2006+

Information technology equipment

A11:2009+AC:2011+A12:2011

Technical documentation

FLIR Systems AB Quality Assurance

Lea Dabiri

Quality Manager